


# India Water Week 2015 FOR INDIA Hydrology Project: Integrated Water Resources Management





RELIABLE, TIMELY, QUALITY, CONSISTENT, PUBLIC DATA

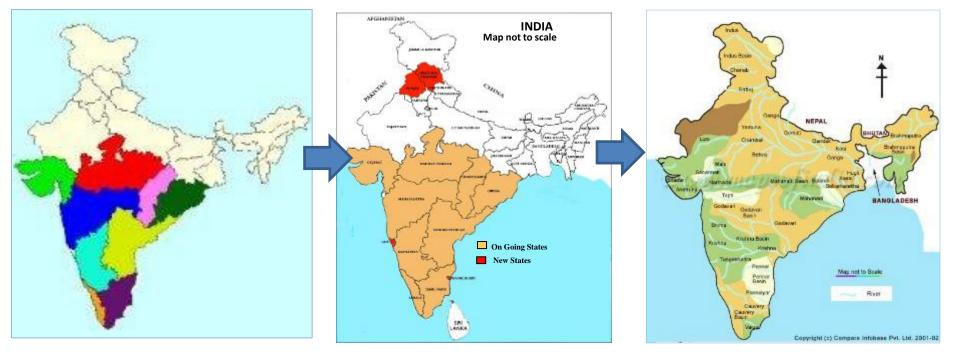




### HP-I (1995-2003) SDR 70.79 M

# HP-II (2006-2014) USD 105 M

# National HP-III (under preparation)



- 9 States
- 6 Central Agencies

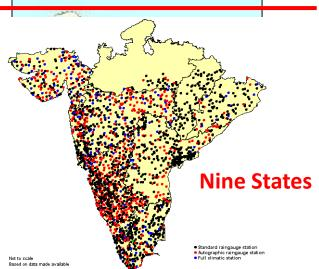
- 13 States
- 8 Central Agencies

### Across All Indian States and UTs

# World Bank aided HYDROLOGY PROJECT



- (1995-2003) SDR 70.79 M Hydrology Project-I (HP-I) was taken up to develop Hydrological Information System (HIS) for collecting hydrological, meteorological and water quality data.
- (2006-2014) USD 104.98 M HP-II was taken up to extend and promote the use of HIS by all potential users concerned with the Water Resources Planning and Management, both in public and private, thereby contributing to improve productivity and cost effectiveness of water related investments.





Both the projects were supported by International Technical Assistance

#### **Project Objective:**

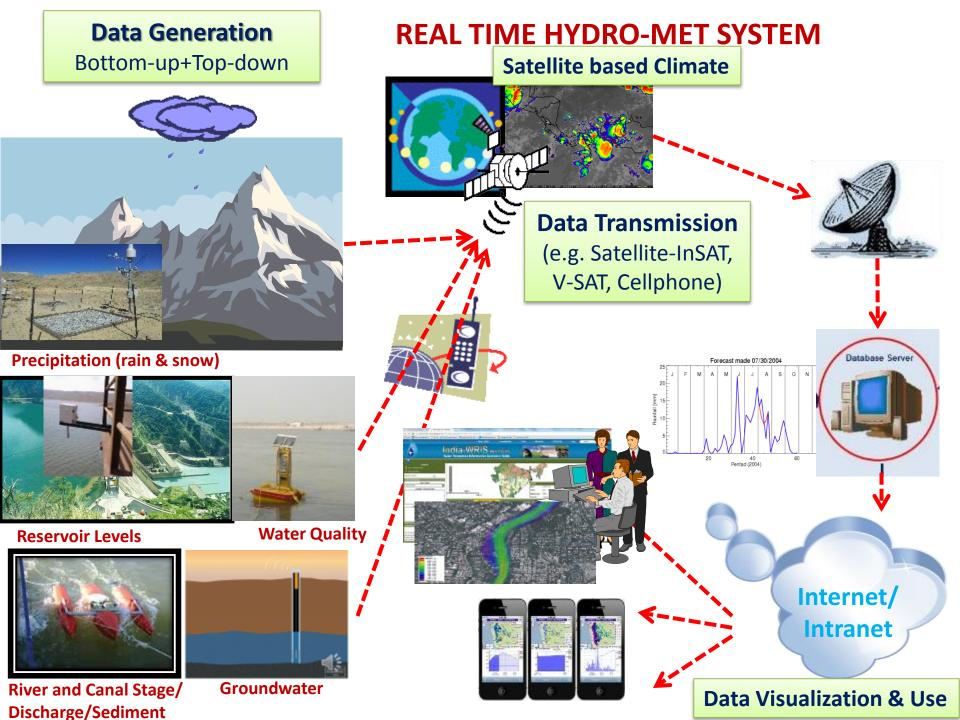
To Improve data, information and knowledge systems to strengthen water resources planning, operation and management across India.

#### **Project Components:**

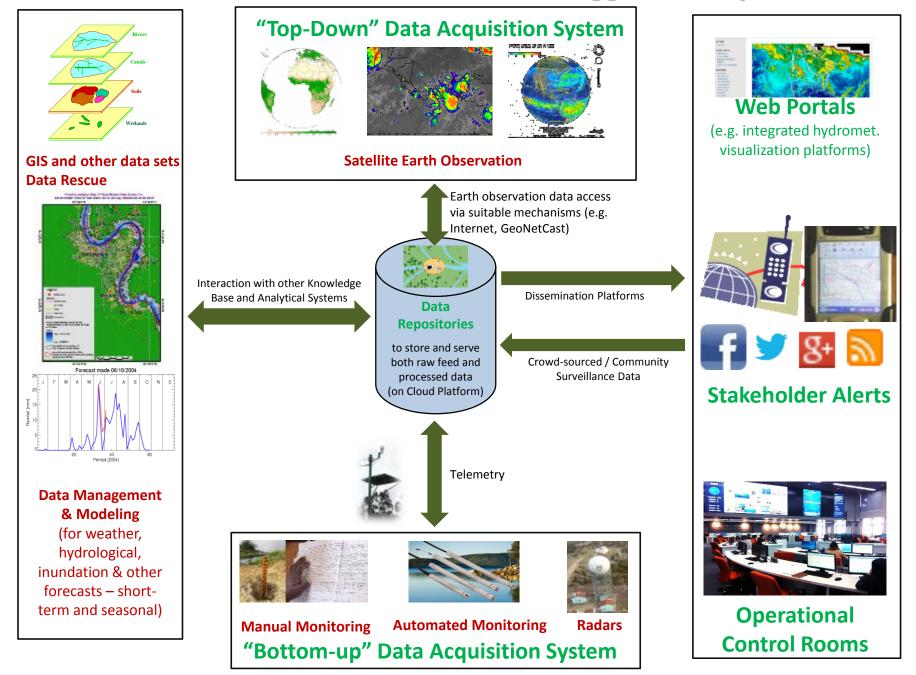
- A. Improving In Situ Water Monitoring system (IWMS)
- **B.** Improving Water Resources Information Systems (WRIS)
- C. Water Resources Management Applications (WRMA)
- D. Strengthening Institutions and Capacity Building

**Budget Outlay:** INR 3000 Crores (USD 500 million) Timeline: Expected to launch by Oct 2015

### Moving towards a programmatic approach



#### **HP3 Vision: Water Information and application system**







- Standardizing Water Resources Monitoring and Information System for the country with uniform procedures and database.
- Enhancing data exchange between Centre & States.
- Improving access to information in the public-domain.
- Introducing country wide generic solutions for flood forecasting and water resources management.
- Developing site specific solutions for water resources planning, operation and management including used of remote sensing based techniques.



# HP2: Real time /Automated Hydro MET

# **Digital GW Recorder Automatic Weather Stations** Water Quality Station Water Level Recorder Krish tchme **Snow Pillows River Flow** Ver IB-O Station Note: CLF: Grating **Output:** NAM CAlchreights - Reliable and timely data in several states of India

- Saving in operating cost by 50% of manual cost.



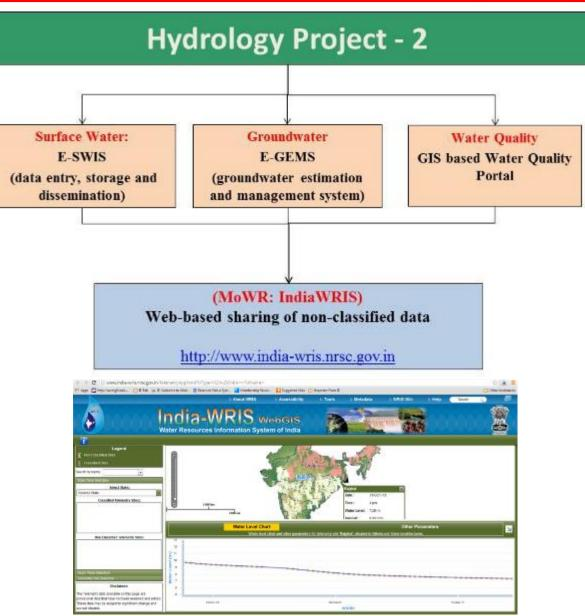
# **Web-Based Water Resources**



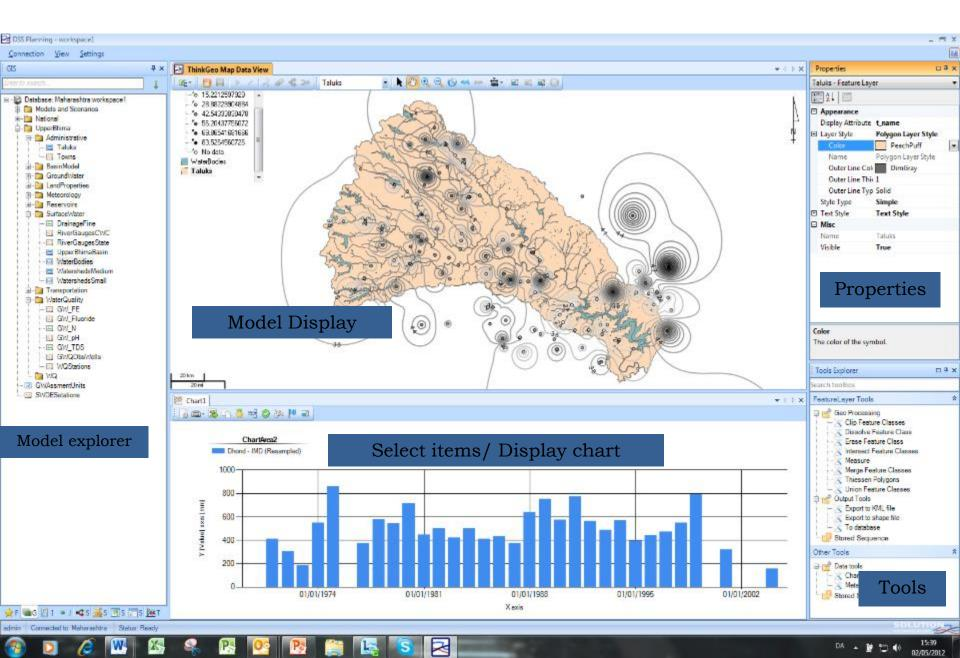
# **Information System**

#### Advantages:

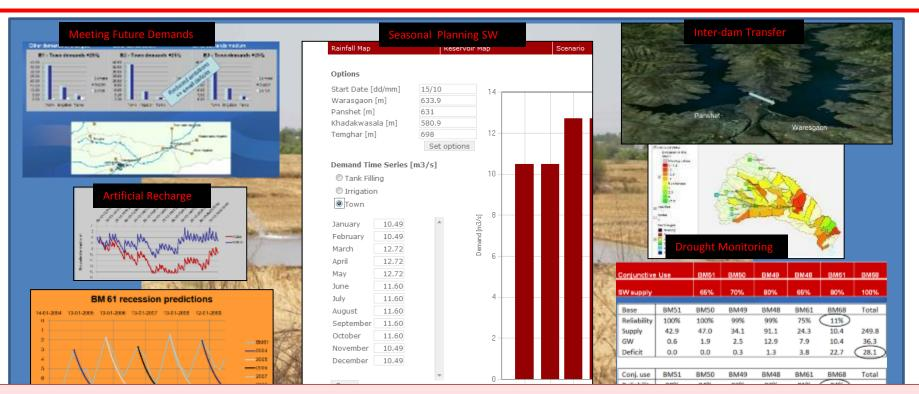
- Standardized database with reliable, transparent and timely access to data.
- Expedite Plan Preparation for water investments using state owned data.
- Enhance exchange among state and central agencies at real time to make decisions at river basin level in particular for flood management and reservoir operation.
- Maharashtra, Karnataka, Tamil Nadu, Puducherry are sharing data in public



# **DSS for River Basin Planning and Management**



# **DSS for River Basin Planning and Management**



# Cost effective designs and investments were supported during HP2

"We must start using the DSS for conflict resolution among states sharing the same river basin resources"

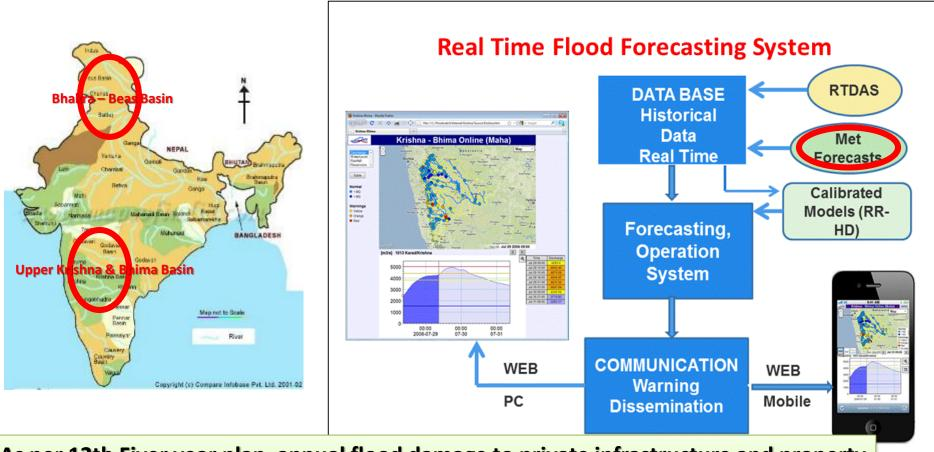
- Senior Government Engineer, WRD, Maharashtra

The states can now optimize their management of surface and groundwater, prioritize problems, test efficiency of possible solutions, and increase the awareness and participation of stakeholders in meeting the challenges of securing water for future generations.

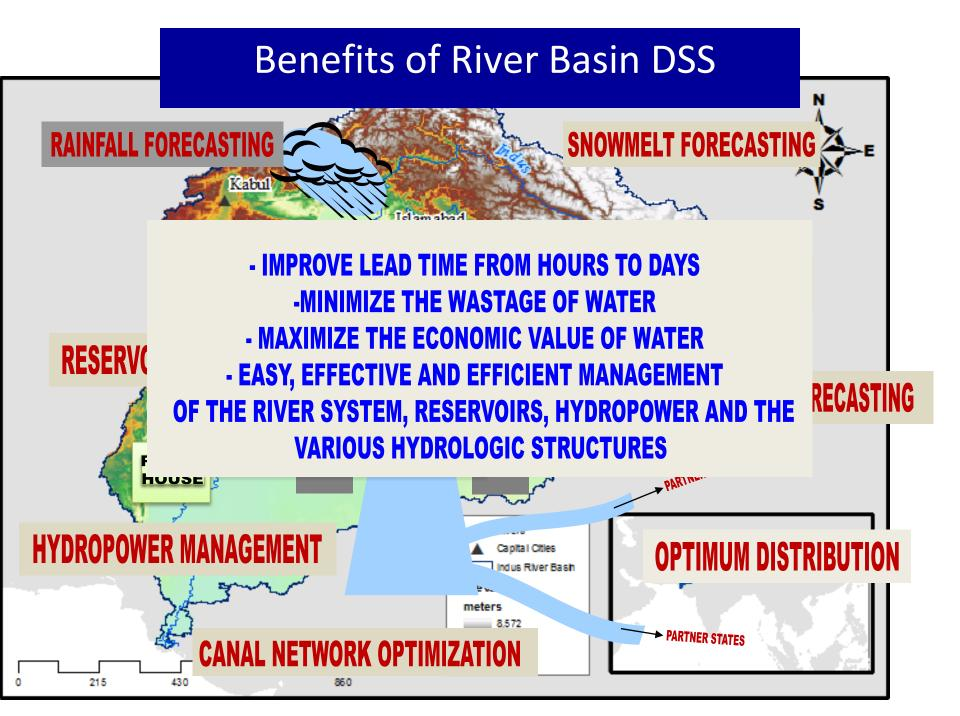




# Developed Stream Flow Forecasting and Reservoir Operation Systems for Flood Management in 2 River Basin Systems

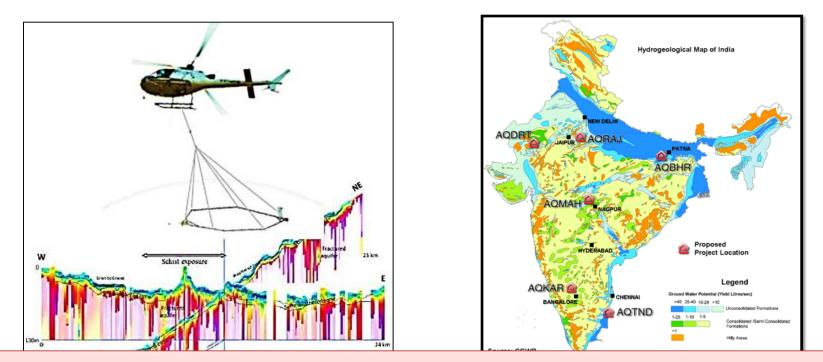


As per 12th Fiver year plan, annual flood damage to private infrastructure and property to be US\$1 Billion (INR 6000 crore) and 3.2 Million people





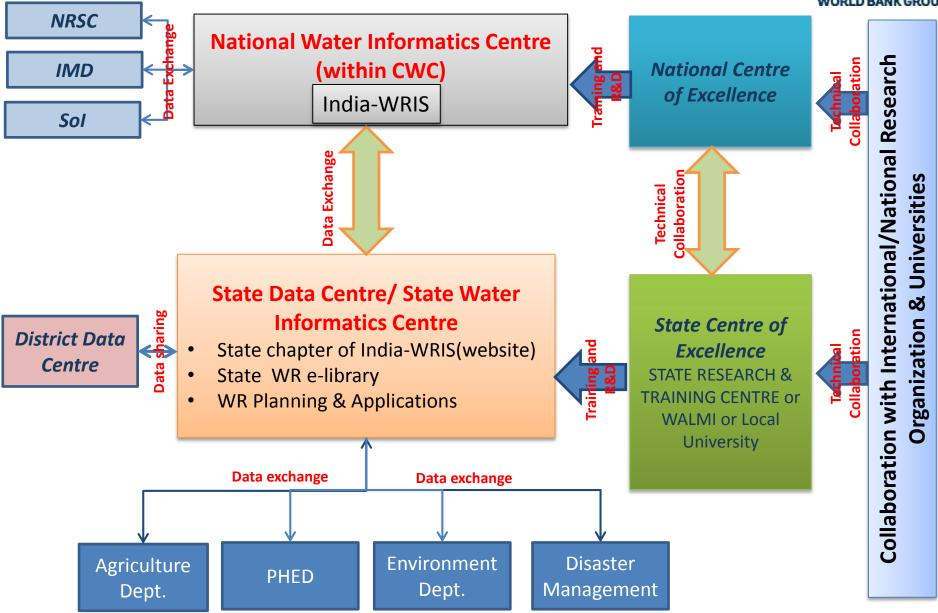
- 3. Groundwater Management (Aquifer Mapping)
- Pilot for National Aquifer Mapping program.
- Time and cost effective Advance Geophysical techniques including Heliborne TEM



Included collaborations with NGRI India; Aarhus University. Denmark and technical guidance of USGS

# PROPOSED INSTITUTIONAL CONCEPT





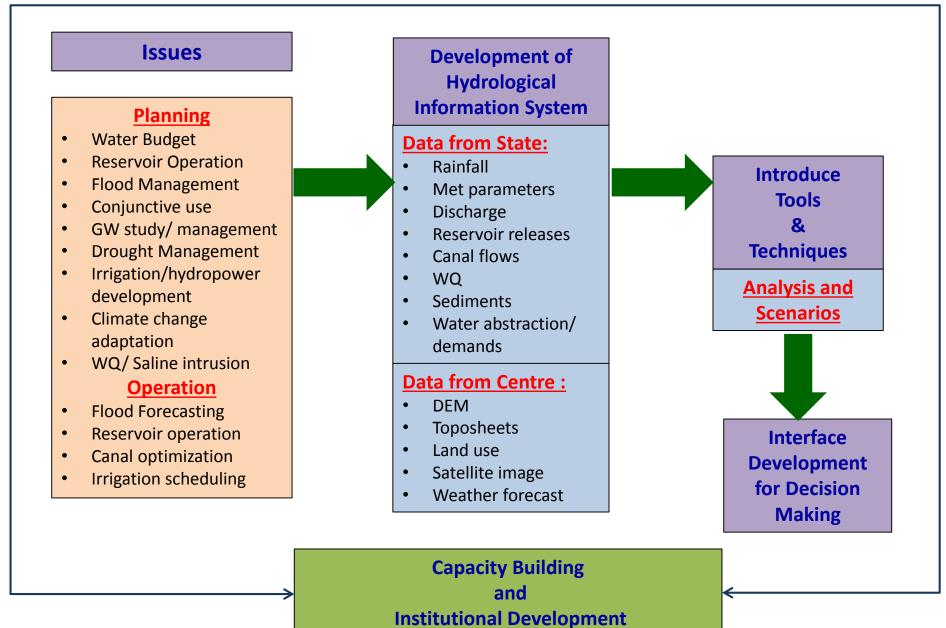


# 'If You Can't Measure It, You Can't Manage It'

# Thank you agaur@worldbank.org

# Approach





**Component A : Improving In Situ Monitoring System** 



- Automated /real time Water monitoring systems across India including climate, rivers, groundwater and usage and water quality.
- Community based monitoring
- Focused survey for flood management, reservoir sedimentation and aquifer mapping.





# B1. Spatio-temporal Centralized database management for data entry, storage and processing.

# **B2. Water Resources Information System**

- Strengthening India's National WRIS web-based portal for water resources information
- Introduce State Chapters to India WRIS

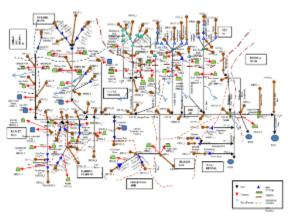
## **B3.** Public-Domain Services

• **Provide public-domain information services** (incl. online open data and map services, digital online libraries)



#### **C1. Water Resources Management Tools**

- Planning and Decision Support Systems for river basin planning, introduction of community based groundwater management, climate risk assessment, water quality management, watershed planning, scenario analysis for investment planning
- Flow/Flood Forecasting Systems for short-term and seasonal forecasts for floods, flows, inundation, drought
- **Operational Management Systems** for reservoirs, irrigation systems operations, flood preparedness, spill management, and other water infrastructure
- Design Tools: improve design tools such as Hydrologic Design Aids (HDA) to improve design practices of water resource infrastructure – web-based







#### **C2.** Water Knowledge Products

- **River Basin Management Plans** (with stakeholder involvement).
- Customizable knowledge portals and mobile Apps; Bulletins (e.g. flood forecasting).
- **Special Issue Based Reports** (e.g. on climate change and basin performance).
- Flagship Knowledge Products (e.g. State of India's Water Resources).



#### **D1. Integrated Water Resources Knowledge Centers**

- Establishment of the National Water Informatics Center (integrated Center of Excellence for water resources knowledge and analysis, including use of modern modeling tools etc.)
- State/basin Level (similar downscaled centers at basin, regional or state levels based on requirements)
- Institutional Modernization Support
- Office Furnishing including laboratory and information management tools

#### **D2.** Water Resources Capacity-Building

- Policy Support
- Strengthened Partnerships with other knowledge providers, open data initiatives, academia, CSOs, internships/visiting experts, international exchange program









## D3. Training & Outreach

- Annual Water Resources Knowledge Forum (showcasing the best of what India has to offer and facilitate knowledge exchange).
- **Training** (including curriculum development, technical courses, refresher courses).
- Multi-media: distance learning (e.g. using videoconferencing), e-learning (e.g. self-paced courses, webinars), vendor fairs, regular video & audio podcasts, documentaries.
- **Competitions** (e.g. Online Tools, Appathons, Hackathons)

# D4. Project Management and Technical Assistance

- Establishment of a permanent WRIS Coordination Secretariat in MoWR
- Support to Project Management Units at IA level
- **Project Implementation Facilitation** (e.g. technical assistance and support for procurement, financial management, safeguards, training and sustainability) at central and state levels
- Project Monitoring (M&E, FMR, progress reporting)